







Exploring the needs, provision & value of green infrastructure for older people with the GHIA online tools

Gina Cavan¹, Sarah Lindley², Matthew Dennis²

¹ Department of Natural Sciences, Manchester Metropolitan University ² Department of Geography, University of Manchester



www.ghia.org.uk









The GHIA project



- Aim: To better understand the benefits and values of urban GI to older people and how GI attributes and interventions can best support healthy ageing in urban areas
- Development of web tools to provide access to project results:
 - Representation, mapping and analysis of project data
 - Translating findings into a set of requirements for a web-mapping system
 - Collate the co-researched and produced outputs, and host them via an online tool

GHIA tools – development process



1. Review existing online decision support tools



2. Develop a set of requirements from GHIA research team



3. Review requirements with GHIA Advisory Group



6. Refine tool based on feedback



5. Test prototype tool with GHIA research team & Advisory Group



4. Develop prototype tool



7. Disseminate tool



8. Analyse responses & evaluate use (impact)

GHIA tools created by:



Three online tools to explore research outputs interactively



Welcome to the GHIA map tools

The Green infrastructure and the Health and wellbeing Influences on an Ageing population (GHIA) project aims to understand the benefits and values of urban green and blue spaces for older people. By green and blue spaces we mean things like parks, gardens, canals and rivers, woodlands, street trees and any other areas of water or vegetation.

Our tools allow you to:

Find out information about the amount of green and blue space in different areas of Greater Manchester.

THE EXTRACT TOOL »

Contribute views about how green and blue spaces in Greater Manchester influence your health and wellbeing and see what others say.

THE VALUE TOOL »

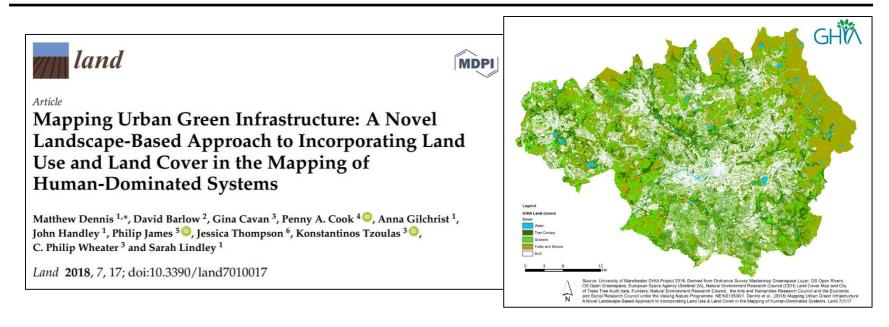
Explore health and green space associations in Greater Manchester. (due shortly).

THE EXPLORE TOOL »

LEARN MORE ABOUT GHIA »



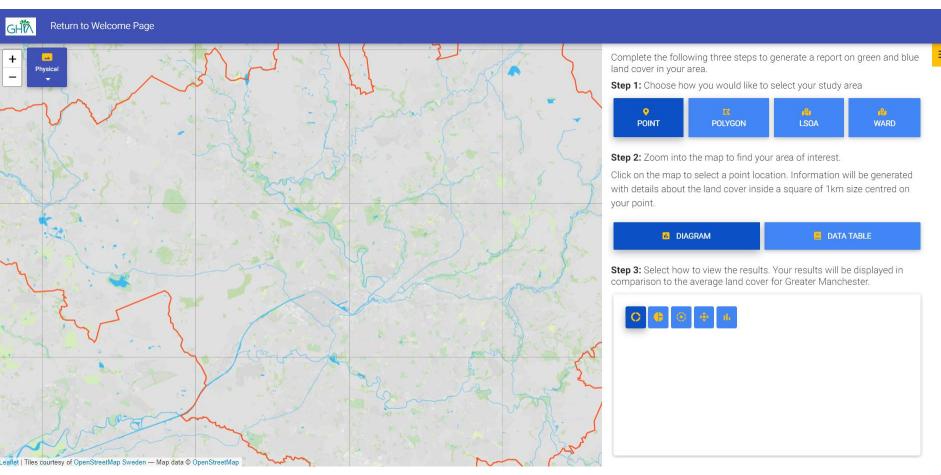




- Function: Users can find information about the amount of green and blue space for their area and compare to GM averages
- Audience: Practitioners, decision-makers, community groups
- **Example:** A local community group wants to apply for funding to improve green space. They use the tool to get data on green cover in their area and how it compares to the ward and GM average

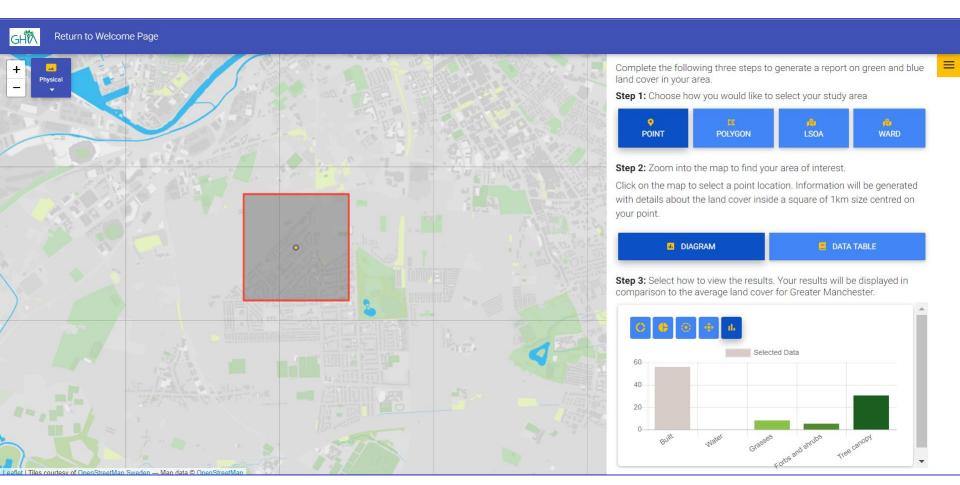


Function: Find out information about the amount of green and blue space in different areas in Greater Manchester



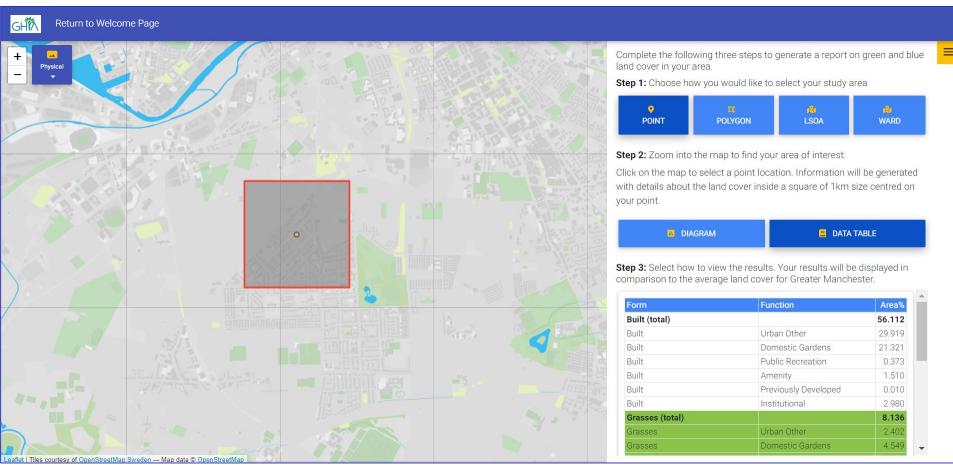


Function: Find out information about the amount of green and blue space in different areas in Greater Manchester





Function: Find out information about the amount of green and blue space in different areas in Greater Manchester

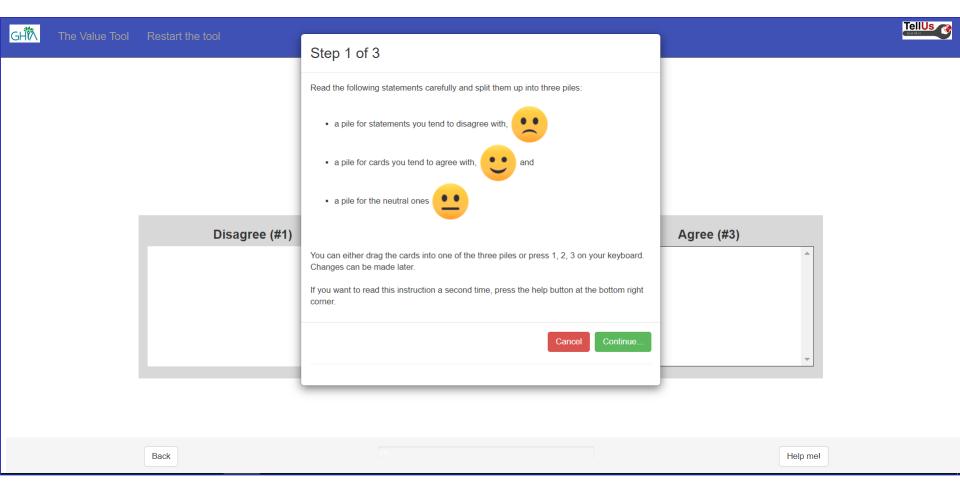




A non-monetary valuation tool based on a Q-sort methodology

- 40 statements used to represent 10 different wellbeing dimensions
- Sorted into degrees of agreement/disagreement
- Analysed to identify distinctive statements and groups
- Used to establish a sub-set of 15 statements for the tool
- **Function:** Users can submit and explore their views on how urban green spaces affect their health and wellbeing, and compare their views with those of other people
- **Audience:** General public, practitioners, community groups
- **Example:** A resident completes the survey to tell us what they personally value about GI for their health and wellbeing. They can see their views mapped and compare their views with others with different age groups and across GM

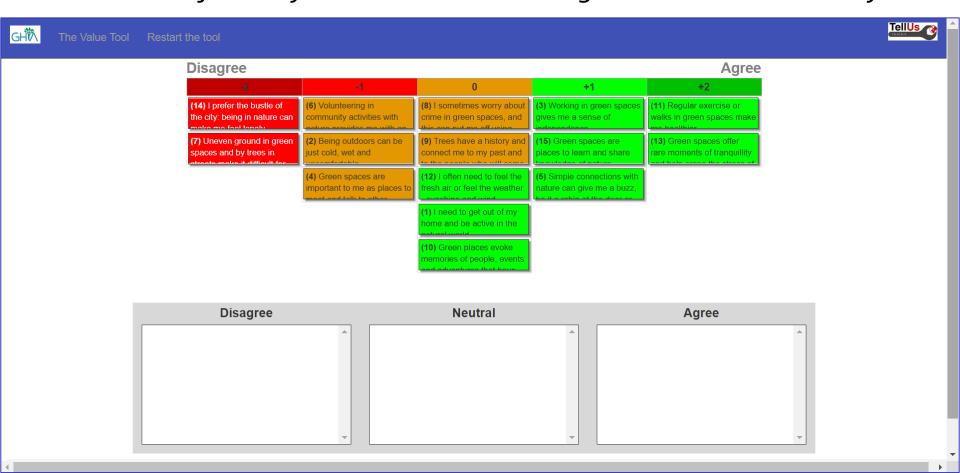




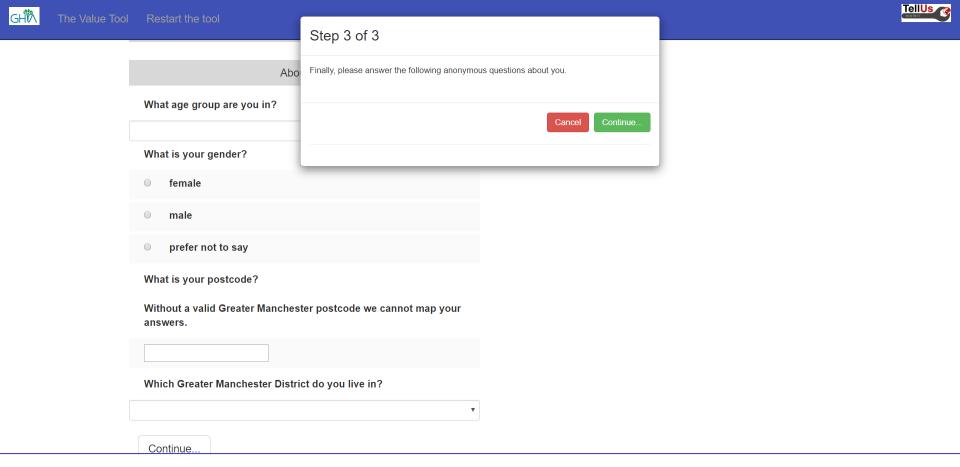






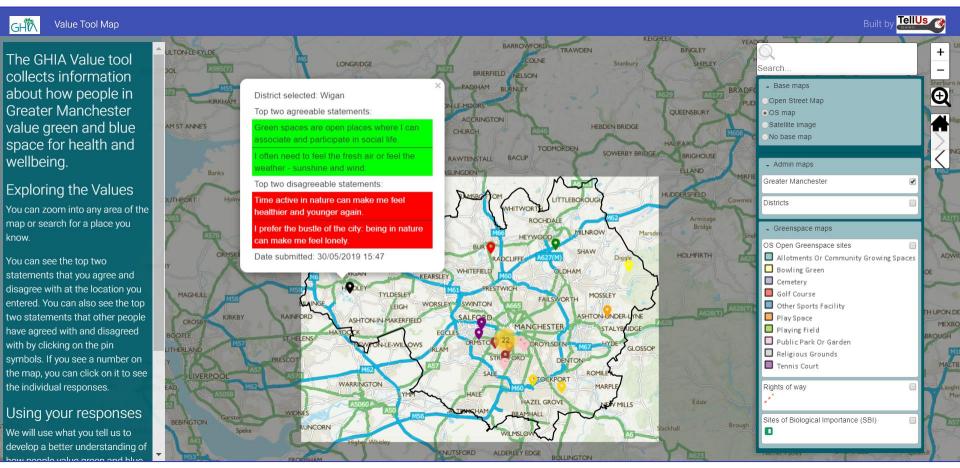








Function: Contribute views about how green and blue spaces in Greater Manchester influence your health and wellbeing and see what others say



Exploring mapped responses

Thank you



Further information

- ► GHIA website: https://ghia.org.uk/
- Follow us on twitter @GHIA_VNN
- Interested in similar tools for your area? Please get in touch via email: g.cavan@mmu.ac.uk / sarah.lindley@manchester.ac.uk

Acknowledgements

- Richard Kingston & Vasileios Vlastaras, Tellus Toolkit, https://www.tellus-toolkit.com/
- John O'Neill, GHIA research team and GHIA Advisory Group